PROURIE ONLY File #:	DEPARTMENT OF ENVIRONMENTAL QUALITY APPLICATION FOR NEW NPDES GENERAL PERMIT 1200-C For stomwater discharges to surface waters from construction activities disturbing one acre or more that do not meet automatic coverage requirements.	DEQ USE ONLY Date Received: Amsurit: \$ Check Name: Check #: Deposit #: Receipt #: Notee;
	∃	

- 1) Disturbs less then one sere and is located in Gresham, Troutdale, or Wood Village.
- 2) Disturbs less than five acres and is located in Albany, Corvallis, Eugene, Milwaukie, Multnomah Co. (unincorporated areas), Springfield, West Linn, or Wilsonville.
- 3) Disturbs less than five acres and is within the jurisdictions of Clackumas Co. Water Broironment Services [Gladstone, areas within Clackumas Co. Service Dist. #1 (excluding Happy Valley), and areas within the Surface Water Management Agency of Clackumas Co. (including Rivergrove)], Clean Water Services (Banks, Beaverton, Cornelius, Durham, Forest Grove, Hillsboro, King City, North Plains, Sherwood, Tigard, Tualatin, and Washington Co. within Urban Growth Boundary), or Rogue Valley Sewer Services (Central Point, Phoenix, Talent, and portions of Jackson Co. in NPDES MS4 permit area).

Please enswer all questions.

	Contract Contract		A. PROJECT	INFORMATION		
1. Cannery Station LLC Applicant (entity legally responsible for permit)		Invoicing information (person or entity legally responsible for payment of annual fee invoice; not a fhird party independent of the applicant)				
					Teresa Bishow @Arlie & Co Contact Name (if different from applicant)	
2911 Tennyson Ave., Suite 400		Invoice Contact Name (if different from applicant)				
	Address					
	Eugene	OR	97408		Address	
	City	State	Zip			
	541-344-5500	teresa@	Parlie.com	City	State	Zip
	Telephone E-Minil Address					
			Telephone	E-Mai	1 Address	
3.	3. KPFF Consulting, Inc			4. Matt Keenan		
A	Architect/Engineering Firm (Erosion & Sediment Control Plan)		Applicant's Designated Brosion and Sediment Control Inspector			
Matt Keenan		KPFF Consulting, Inc				
Project Manager		Company Name				
	541-684-4902 Matt.Keenan@kpffcivil.com		541 -684-49 02	Matt.Keenan@	⊉kpffcivil.com	
	Telsphone	hone E-Mail Address		Telephone	B-Mai	l Address

^{*}A project may be eligible for "automatic coverage" under NPDBS general permit 1200-CN if stormwater does not discharge to a water body with a TMDL or 303(d) listing for sediment or turbidity and it meets one of the following criteria (see 1200-CN at http://www.dec.state.or.us/wo/wapermit/decs/seneral/modes1200cn/1200CNPermit.udf):

5. Cannery Station			6. Nature of Construction Activity		
Name of Project			☐ Single Family (SIC Code 1521)		
Highway 101/Munsel Lake Rd			X Multi-Family Residential (SIC Code 1522)		
Address or Cross Street			X Commercial (SIC Code 1542)		
Florence	OR	97439	☐ Industrial (SIC Code 1541)		
City	State	Zip	Highway (SIC Code 1611)		
	State	ДÞ	X Utilities (SIC Code 1623):		
Lane		4.000	Other (include SIC Code):		
County			9 Project Circu		
7. Approximate location of center of site:			8. Project Size:		
Latitude:44.008139			Total Site Acreage (acres): 16.87		
Longitude: -124.100249			Total Disturbed Area (acres): 16.87		
**For assista	nce: DEQ Location To	ool at			
	.deq.state.or.us/llid/llia				
9. Stormwater runoff du	ing construction will fl	low to:			
☐ Infiltration device(8)				
Creek/Stream (prov					
(a-1)	ne of receiving stream f		a		
	wer or drainage system	i (provide name o	of receiving stream for system): Munsel Creek, Pacific Ocean		
Other:					
	10.Stormwater runoff during construction discharges directly to or through a storm sewer or drainage system that discharges to a water body with a Total Maximum Daily Load (TMDL) or 303(d) listing for turbidity or sedimentation? YES NO				
**For assistance: DEQ Lookup Tool at http://d					
			.deg.state.or.us/tmdl/default.aspx**		
	B. LA	ND USE COMP	ATIBILITY STATEMENT		
application. Attach the or	iginal LUCS and, if ap authority indicates on	plicable, written f	hat has been completed by the local land use authority with this findings by the local authority. DEQ will not process the application hat the project is compatible with the local acknowledged		
A copy o	f this form may be foun	d at http://www.d	leq.state.or.us/pubs/permithandbook/generallucs.pdf		
	C. SIGNATURE	OF LEGALLY	AUTHORIZED REPRESENTATIVE		
The legally authorized rep	resentative must sign th	e application.			
I hereby certify that the information contained in this application is true and correct to the best of my knowledge and belief. In					
addition, I agree to pay all permit fees required by Oregon Administrative Rules 340-045. This includes a compliance determination fee invoiced annually by DEQ to maintain the permit.					
Name of Legally Author	rized Representative (Type or Print)	Title		
or magaziy rection		- 164 or rum)	A		
Signature of Legal	ly Authorized Repres	entative	Date		

To authorize permit registration, the following must be completed and submitted to the appropriate DEQ regional office or DEQ Agent (see list of offices in application instructions, pp. 3-4): | DEQ application form signed by the Legally Authorized Representative and meeting the signature requirements below. | DEQ LUCS by local land use authority indicating the activity is compatible with local acknowledged comprehensive plan and land use regulations. Include the Findings if so stated on the LUCS. | Stormwater Erosion and Sediment Control Plan Narrative, if applicable. | Stormwater Erosion and Sediment Control Plan Drawings; full-sized hard copy and electronic PDF files. | Effective 11/1/12, the fee for a new application is \$1,629 payable to Oregon DEQ and you must submit it with this application. Please note that DEQ will also invoice you for an annual fee of \$826 if your project needs permit coverage for more than a year. These fees are subject to change; please visit http://www.deq.state.or.us/wq/wqpermit/stminfo.htm for current fees. If you are sending your application to a DEQ Agent, check with the DEQ Agent for appropriate fees and make check payable to the DEQ Agent.

Application Instructions

A. PROJECT INFORMATION

- Enter the legal name of the applicant. Permit coverage will be issued to this entity. This is the person, business, public
 organization, or other entity responsible for ensuring that erosion and sediment controls are in place and in working order through
 the life of the project.
 - The name must be a legal, active name registered with the Oregon Department of Commerce, Corporation Division in Salem at 503-378-4752 or http://egov.sos.state.or.us/br/pkg web name srch inq.login, unless otherwise exempted by their rules. If the name of the applicant is not registered with the Corporation Division and the applicant is a business entity, attach legal documents that verify the entity's existence with the application. The applicant may not use an assumed business name.
 - Permit coverage may be transferred from one party to another. For example, a developer may apply for a permit and then transfer
 the permit to a contractor. Transfer forms are available from DEQ or at http://www.deq.state.or.us/wq/stormwater/constappl.htm.
- 2. Provide invoice contact information for billing of DEQ annual permit fee if different from the applicant in #1 above. This is the person or entity legally responsible for payment of the annual fee invoice, not a third party independent of the applicant.
- 3. Provide contact information for the Architect or Consulting Engineer who designed the Erosion and Sediment Control Plan (ESCP).
- 4. Provide information on the Erosion and Sediment Control Inspector. This is not a DEQ or DEQ Agent inspector; this is an inspector employed by the applicant. If the inspector has not been selected yet, please provide the name of consultant who prepared the ESCP and their ESC certification. When the inspector is selected, submit to DEQ or to the DEQ Agent, the name, contact information, training and experience (see condition A.12.b.iii of the 1200-C).
- 5. Provide the common name of the project (for example, the name of the subdivision), the location of the site with respect to crossroads in the area, and, if available, a street address.
- Check the box that best describes the nature of the construction activity. If "other" is selected, describe the use and include a Standard Industrial Classification Code (visit http://www.osha.gov/pls/imis/sicsearch.html for codes).
- Enter latitude and longitude for the approximate center of the site (DEQ Location Tool at http://deqgisweb.deq.state.or.us/llid/llid.html or at http://deqapp1/website/lit/data.asp).
- 8. Provide information on the project size as indicated (based on the total project and not just a single phase).
- Indicate where stormwater runoff during construction will flow. Use your best judgment to determine the name of the receiving water body.
- 10. Indicate whether stormwater runoff during construction will discharge directly to or through a storm sewer or drainage system that discharges to a Total Maximum Daily Load (TMDL) or 303(d) listed water body for turbidity or sedimentation. To make this determination, the following tools are available on DEQ's website:
 - Map and table: http://www.deq.state.or.us/WQ/TMDLs/basinmap.htm
 - Lookup tool: http://deq12.deq.state.or.us/tmdl/default.aspx

B. LAND USE COMPATIBILITY STATEMENT

Complete as indicated.

C. SIGNATURE OF LEGALLY AUTHORIZED REPRESENTATIVE

DEFINITION OF LEGALLY AUTHORIZED REPRESENTATIVE:

Please also provide the information requested in brackets []

- Corporation president, secretary, treasurer, vice-president, or any person who performs principal business functions;
 or a manager of one or more facilities that is authorized in accordance to corporate procedure to sign such documents.
- Partnership General partner [list of general partners, their addresses, and telephone numbers].
- Sole Proprietorship Owner(s) [each owner must sign the application].
- · City, County, State, Federal, or other Public Facility Principal executive officer or ranking elected official.
- Limited Liability Company Member [articles of organization].
- Trusts Acting trustee [list of trustees, their addresses, and telephone numbers].

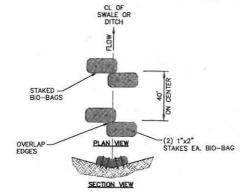
(please see 40 CFR §122.22 for more detail, if needed)

APPLICATION AND FEE SUBMITTAL

Submit this application, Narrative Parts I, II & III (if applicable), LUCS, Erosion and Sediment Control Plan(2 full-sized hard copies and 1 PDF copy), and the applicable fee to the appropriate DEQ regional office or DEQ Agent listed below. Contact the appropriate DEQ regional office or DEQ Agent for the best way to submit the electronic version of the ESCP.

- If you are in an area serviced by a DEQ Agent, check with the DEQ Agent for appropriate fees and make check payable to the DEQ Agent.
- If you are sending your application to DEQ, the fee for a new application is \$1,629 payable to the Oregon DEQ. Please note that DEQ will also invoice you for an annual fee of \$826 if your project needs permit coverage for more than a year. These fees are subject to change; visit http://www.deq.state.or.us/wq/wqpermit/stminfo.htm for current fees.

DEQ Northwest Region	DEQ Western Region	DEQ Eastern Region
2020 SW 4th Avenue, Suite 400	165 East 7th Avenue, Suite 100	700 SE Emigrant Avenue, Suite 330
Portland, OR 97201-4987	Eugene, OR 97401	Pendleton, OR 97801
503-229-5438 or 1-800-452-4011	541-687-7326 or 1-800-452-4011	541-278-4605 or 1-800-452-4011
City of Eugene	City of Hermiston	City of Troutdale
99 W. 10th Avenue	215 Gladys Avenue	342 SW 4th Street
Eugene, OR 97401	Hermiston, OR 97838	Troutdale, OR 97060
541-722-5519	541-667-5025	503-674-7270
Clean Water Services	Rogue Valley Sewer Services	Clack Co. Water Environmental Services
2550 SW Hillsboro Highway	138 West Vilas Road,	150 Beavercreek Road, Suite 430
Hillsboro, OR 97123	PO Box 3130	Oregon City, OR 97045
503-681-5101	Central Point, OR 97502	503-742-4567
Includes Banks, Beaverton, Cornelius,	541-353-4594	Unincorporated Clackamas County and areas
Durham, Forest Grove, Gaston,	Includes Central Point, Phoenix, Talent,	within the Cities of Rivergrove and Gladstone
Hillsboro, King City, North Plains,	White City and portions of Jackson Co.	
Sherwood, Tigard, Tualatin, and portions	- 10 00 00 00 00 00 00 00 00 00 00 00 00	
of Washington Co.		/



NOTES:

 STAKING OF BAGS REQUIRED USING (2) 1" x 2" WOOD STAKES OR APPROVED EQUAL PER BAG.

2. DRIVE STAKES MINIMUM 12" INTO GROUND SURFACE.

BIO-BAG CHECK DAMS

N.T.S.

ATTACH FILTER
FABRIC TO STAKES

2"x2" WOOD POST OR
STEEL FENCE POST

REINFORCING NETTING
AS REQUIRED

TO STAKES

SIDE VIEW

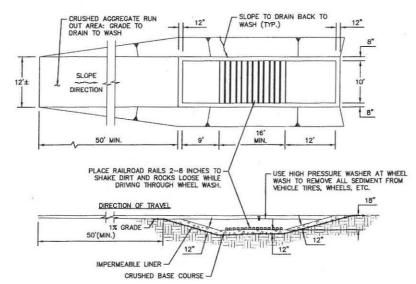
 INSTALLATION SHALL FOLLOW THE MANUFACTURER'S RECOMMENDATIONS.

6' MAX

FRONT VIEW

2. FILTER FABRIC - USE MINIMUM OF 36" WIDE ROLLS.

5 SEDIMENT FENCE
EC3.0 N.T.S.

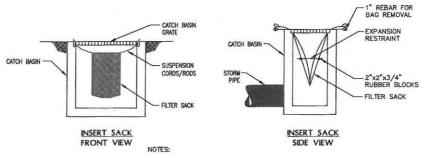


NOTES:

1. CONTRACTOR SHALL PROVIDE SUMP PUMP, ABOVE GROUND PIPE, AND LARGE SIZE ORIFICE SPRINKLER TO SPREAD OVER EXISTING VEGETATION. SUBMIT DESIGNATED SPRINKLER AREA TO ENGINEER FOR APPROVAL.

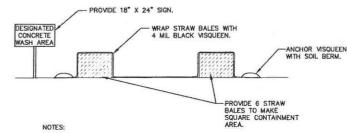
- CONTRACTOR TO MAINTAIN WHEELWASH DAILY BY REMOVING ACCUMULATED SEDIMENT AND SEDIMENT LADEN WATER FROM WHEEL WASH WHEN ACCUMULATION REACHES 50% OF VOLUME. THEN FILL WITH WATER TO MAINTAIN 12" OF WATER IN WHEELWASH AT ALL TIMES.
- CONTRACTOR RESPONSIBLE FOR ENSURING PROPER PERFORMANCE OF THIS ESC MEASURE INCLUDING DRAINAGE TO AND AWAY FROM MEASURE.
- CONTRACTOR TO REPAIR IMMEDIATELY ANY PROBLEMS PREVENTING PROPER PERFORMANCE OF THIS ESC MEASURE OR ITS UPSTREAM/ DOWNSTREAM CONVEYANCE STRUCTURES.
- SEDIMENT REMOVED SHALL BE DISPOSED OF ON-SITE IN SOIL STOCKPILE AREA FOR RE-USE OR OFF-SITE TO A CITY APPROVED DISPOSAL FACILITY.





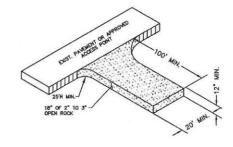
 INSTALL FILTER FABRIC INLET PROTECTION ON ALL NEW INLETS CONSTRUCTED ON PROJECT.





 INSTALL A CONCRETE WASH OUT, CONSTRUCTED WITH STRAW BALES, LINED WITH PLASTIC, AND A VISIBLE SIGN STATING, "DESIGNATED CONCRETE WASH AREA," LOCATE THE WASH OUT IN A PLACE THAT WILL BE ACCESSIBLE TO CONCRETE TRUCKS SIZE TO THE PROJECT.





CONSTRUCTION ENTRANCE
N.T.S.

Rowell Brokaw Architects

Rowell Brokaw Architects, One East Broadway, Suite 3 Eugenc, Gregon 97401 Voice (541) 485-1003 Fax (541) 485-7344



CANNERY STATION FLORENCE, OR

FINAL PUD - PHASE 1 LOTS 1-6

CLIENT:



ARLIE & COMPANY 2911 TENNYSON AVENUE SUITE 400 EUGENE, OREGON 97408

(541) 344-5500

ISSUED:

10/14/2008 - TENTATIVE PUD

5/17/2012 - FINAL PUD - PHASE 1



EXPIRATION DATE: 6/30//9

PROJECT #: 307827.00
DRAWN BY: AMF
CHECKED BY: MK
FILE NAME:
DATE: 03/18/2013

CANNERY STATION

EC3.0

EROSION CONTROL DETAILS

3 OF 3